Model for Geologic Risk Management in the Building and Infrastructure Processes

Liber Galban Rodríguez

Geology Engineer, Instructor Professor, Candidate to PhD. Universidad de Oriente, Constructions Faculty, Hydraulic Engineering Department Postal Address: Universidad de Oriente, Facultad de Construcciones, Avenida Las Ameritas, S/N, Sede Mella, Santiago de Cuba, Cuba. CP:90800 email: <u>liberg@fco.uo.edu.cu</u>

Abstract

The geologic risks management is a process that requires to follow the tendencies of the new models of technological innovation. Nowadays it becomes necessary to elaborate an specific model for the management of the geologic risks, that is adapted to the peculiarities of the current development of the building and infrastructure systems; and allow the use of the current tools as the GIS, Wombs, Analysis Cost Benefit, etc., for the organization and the control of the knowledge management and final quality of the executed works. To model with the processes management could be an alternative form before this task. Proposing in this occasion a variant to negotiate from this perspective the management of geologic risks in the building and infrastructure processes.

Keywords: Model, risks, management, geological hazards, process management, buildings, infrastructures.

Introduction

According to the resulting comprehensive geological science, many scientists in other fields tend to erroneously point to some primary or secondary geological events as not owned by or for study by geologists. This interpretation of the insufficient knowledge of geology as a science, mother of geosciences, and the fields and branches of this science. A summary of the sources suggests that, in principle, the geology is the science that studies the formation and origin of the Earth and its component materials inside and out, as well as, the study of all phenomena and physical and chemical processes natural, and its evolution over time, taking place on the planet Earth from its own emergence, focusing greater focus to those that occur in its outer part, or the crust.

Understand then, for example, the relationship between atmospheric phenomena and their impact on the earth's crust are studied by this science, or that relations between phenomena that originate within the earth with clear consequences in climate and our atmosphere, are

also studied by geology, is a logical question for geologists. So also the actions performed by men and affecting one or more components of the earth's crust and the evolution of terrestrial flora and fauna and their footprints on the rocks, are also under consideration, among others, science geology.

Important aspects of this science are the geological processes and phenomena, also known geological events. The geological events taking place on planet Earth, and create transformations that occur in a slow or sudden. However, each may be equally fatal to society depending on a number of factors that are discussed below.

The planets own forces are born of the Earth, but project their effects in different ways in the land surface and the outer space. These forces include gravity, magnetism, physicalchemical reactions and geological processes associated with them. Taken together generate the tectonic plate movements, surveying and land decreases, the eruptions of volcanoes, geysers and fumaroles, springs, earthquakes, tsunamis, changes in relief, the secular changes of climate and a varied range of events related to the formation and transformation of substances and the landscape. In summary, internal forces of the planet determines the landscape of the earth's surface, whose influences on the environment and life are crucial for the present and the future of society (Iturralde-Vinent, et al, 2006).

Slow or cumulative events are those that act over a long period of time, so that its effects are evident by inspection. The assignment to the environment and society of these events occurs through the accumulation, in addition, tens of thousands years. For example, karst processes, where cavitations occurs and subterranean (popularly known as "caves"), changes in the relief surface (hummocks, among other forms) (Figure 1), or the presence of small concentrations of substances harmful in rocks, soils and natural waters, which were not detected by specific studies, and they can concentrate to unhealthy levels due to the consumption of water and plant to be drawn from these media.



Fig. 1. Karst formations, wooded hills of the Viñales Valey Pinar del Rio, Cuba. Photos: grind León, 2004, <u>http://www.mappinginteractivo.com/plantillante.asp?id_articulo=815</u>

Other events are slow secular movements of the ground, which typically occur at speeds that are measured in millimeters per year, but eventually come to cause major changes in

the topography and buildings affect the coast, or over the rivers. By contrast, sudden event, usually catastrophic, are those that occur by the release in a short space of time, some energy inside the Earth and its combination with external phenomena, resulting in volcanoes, earthquakes (Figure 2), landslides, mudslides, floods, etc. (Iturralde-Vinent, et al, 2006).



Fig. 2. Sudden geological event. Earthquake Haiti, registered on January 12, 2010 at 16:53:09 local time (21:53:09 UTC) with epicenter at 15 km from Port au Prince, Haiti's capital. Views of National Palace and collapsed buildings in downtown Port au Prince. http://es.wikipedia.org/wiki/Terremoto de Hait%C3%AD de 2010

Hence, to know what kind of events can occur in the future in a given region, although not known exactly when and at what level can occur, is an activity of fundamental importance in guiding the development of a region, so that the impact of these events is the minimum possible and do not pose a disruption to the social and economic development of it. Knowing the potential effects and / or losses that may occur in the social and material allows within development plans and investment programs, you can define measures to prevent or mitigate the consequences of future disasters, whether through involvement in the occurrence of the event, if this is possible, or modifying the conditions conducive to its effects occur.

Geological risks

Geological risks are part of a broad set of risks that would be encompassed between environmental hazards, and grouped into classes according to their origin. The definition of geological risk has been addressed by several authors. One of its early definitions, formulated by the U.S. Geological Survey in 1977, states that geological risk means any geological condition, process or event which represents a potential threat to the health, safety or welfare of a group of citizens or functions of a community or economy. Geological risks cannot arise from simple description of the material or natural processes. Not conceive, either, regardless of the purpose for which they can cause on people, on their work or in general on the ecological balance (Brusi, 2003).

According to Ayala (1992), geological hazards are those processes, events or situations that take place in the geological environment and can cause damage or harm to communities or infrastructure that are vulnerable zones occupying a territory. Also understood as a process,

situation or event in the geological, natural, induced or a mix that can generate economic or social harm to any community, and whose prediction, prevention or correction geological criteria are to be employed. Another definition are understood as a circumstance or situation of danger, loss or damage, social and economic, due to geological condition or a possibility of occurrence of geological process, induced or not. (Ogura - Macedo Soares, 2005). It is also distinguished, which are defined as processes occurring within the sediment (building, gas generation, break-cementing ,...) and require no action by external actors and those who are conditioned by the action of some external factor, natural (volcanism, uplift, subsidence, tectonic collapse, diapirism, currents, tsunamis, hurricanes...) or artificial (fluid extractiongas-or oil, etc).

They all agree that geological hazards can be caused by natural or induced. In this sense, there are situations in which man's interaction with the environment that creates a potential risk situation, since human action itself has a "trigger" mechanisms to natural hazards or natural geological events could pose a or generate social harm and / or economic (Orberá - Ramirez, 1994). Geologic events that could represent potential threats to society, characterized by its unpredictability and its deadly consequences, but more dangerous is the degree of ignorance that exists at various levels on the types of risks they generate. Several authors have worked on the lines of classification of geological hazards, most of them agree classified according to the conditions that gave rise to them, namely:

- Natural geological risks
- Geotechnical risks.

<u>Geological risks of natural kinds</u> are those that are not produced at source by the hand of man, although could empower, they can originate from inside the Earth because its structure and together are known as endogenous or come from outside and are called exogenous. A summary of the literature describes them according to exogenous or endogenous origin is as follows (Galban, 2009):

Endogenous Geologic risks	Earthquakes, volcanic eruptions, liquefaction or liquefaction, tectonic movements, Tsunamis, karst, natural gas and hazardous substances, hydrothermal mineralization, cracks, cavities and landslides collapses, expansive soils, land subsidence
Exogenous geological risks	Storms, hail, cyclones, tornadoes, coastal flooding, river flooding, overflows of rivers and streams, erosion and sedimentation, impact of meteorites, salinization, desertification and drought, wind erosion, landslides, rockslides, avalanches

<u>The geotechnical risks</u> are induced geological hazards and enhanced by human error of calculation and lack of prevention in civil engineering. O is for errors of calculation and estimation of physical - mechanical properties of the soil, the failure of natural geological processes and phenomena and to non-works adaptation of certain parameters of resistivity, with the actual probability of occurrence of disastrous events natural or technological. And those caused by population growth, intensive agriculture in unsuitable areas, lack of evaluation of different types of long-term effects, etc. (Galbán, 2009).

Too many examples of risks induced by human activity, some examples include: landslides resulting from the change in the balance pending the construction of roads, broken dams or reservoirs (Figure 3), the subsidence of the land by mining, overuse of aquifers or tubing associated with water pipes, earthquakes triggered in rapid filling of reservoirs, settlement, subsidence and cracks of buildings on soft ground, among others.




Fig. 3. Saint Dam Disaster. Francis, Francis, Los Angeles County, California, USA. Completed in 1926, the March 12, 1928, catastrophically failed due to geotechnical calculation errors during execution, killing more than 600 people. _Francis_ Dam Images from the start of the gap (A), after the disaster (B) and current image of the remains of the dam base (C). Http://en.wikipedia.org/wiki/St._Francis_Dam

The different types of geological hazards can interact with each other, and in the present predominance of one other side effect, which can complicate the situation and increase the vulnerability of the object of work in question. Because we cannot conceive without independent analysis finally perform a risk assessment as a system, supplementing these with geophysical, geodynamic, geomorphological and hydrogeological risk maps, etc.), Which in the literature does not appear specified in this way, although if certain risks related to or associated primary and secondary or used geographic information systems to determine a certain level of risk.

These questions denote that the geological risk in terms of construction and infrastructure projects, whether it is characterized, it is also necessary that depending on the use of this knowledge, take administrative measures and technological lead to ensure a certain level of safety therein.

The geological risk management in the building and infrastructure processes

Management is a modern concept, an issue that brings together aspects such as research, planning, organization, evaluation, management, analysis, implementation, monitoring and control (Kootz, 1998). Meaning that, properly inserted according to mitigate geological hazards, is a very useful working tool in the construction processes and infrastructure.

Considering all the prerogatives analyzed, taking into account the concepts related to the previously defined geological risk is defined for this investigation and <u>management of geological risk</u>, the activity which is responsible for the studies to be made of the phenomena or processes related to land and geodynamic processes or phenomena induced by human activity that affect projects and / or works of engineering, civil infrastructure, situated or in the future be located on the ground, so that these help plan, organize, manage, evaluate and control the organizational measures, techniques or technology that are issued for these projects or works, aimed at preventing or mitigating the effects of disasters caused by geological events of natural or anthropogenic (Galbán, 2009).

More broadly we can say that the geological risk management is performed to predict the consequences (risk) that future geological phenomena and natural or induced processes (risk) will have on a particular work or project which conceived man takes implicit or no transformation of reality (vulnerability) and therefore it becomes necessary to make organizational and technological measures to reduce its impact (management). (Galbán, 2009)

The biggest problem is that risk management is a problem internationally long term, decision makers have not always been particularly good at planning long-term development, or have spent much money in reducing these long-term risks (Monge, 2003). Therefore, precisely because their role is aimed at carrying out certain transformations of reality, needs to be contextualized and based on this pose a mechanism enabling the extent of the real possibilities of each country.

The risk may generate an infrastructure construction project and may be permanent or recurrent, affecting the daily lives of people and possibilities for development of an area or region in general. Also a risk that translates into a disaster, the event must be of a very large, as in some cases a series of small events, caused or enhanced by the construction of an infrastructure project may be more disastrous one of considerable magnitude. Similarly, a small phenomenon may be a warning that conditions are brewing risk in the future, may lead to a disaster of great magnitude.

The effect of construction and infrastructure projects in the generation of risk can occur in two ways: In the process of construction and operation, when trigger reactions of nature such as floods, droughts and landslides, especially when they cause deforestation, Inadequate management of soil, drainage and flood areas, wetlands, or artificial fillers between some elements. And the other way to generate risk is due to the permanent exhibition of the construction projects and infrastructure to natural geological phenomena induced which multiplies the effects on people and ecosystems in general (Monge, 2003).

To reduce the risk in the construction processes and infrastructure can be put in place, both prevention and mitigation, so that the effect is minimal. The prevention is to avoid or prevent natural events or generated by human activity are causing disasters. For its part, mitigation is the result of an intervention designed to reduce risks, trying to change the nature of the threats, in order to reduce vulnerability, so that it would mitigate the potential damage on the life and property (Cardona, 2001).

Correspondingly, one should consider that any measures designed to reduce or eliminate a risk, is closely related to processes in the medium and long term established for the development of a country or region, why should be incorporated into programs upgrading of enterprises implementing construction projects, or what is the same, should be incorporated into a management process, a process that should be developed or designing using different measures or tools. Today, these measures fall into two basic types:

- Structural measures.
- Non-structural measures.

Structural measures of prevention and mitigation are employed engineering works to reduce or lead to "acceptable" levels the risk that a community is exposed. They run directly on site and can be classified as preventive or corrective control. Its construction requires engineering design and optimization of resources, as well as, an Environmental Management Plan that will enable the reduction of the impact generated (Collective of authors. 2005).

There are several types of structural measures for treatment of landslides, erosion, floods, torrential floods, earthquake damage, among others, some of them are:

For landslides: The removal and / or shaping the contours of the ground or slope, which is performed in order to increase its stability, an issue that can be achieved by building trenches stabilizers, shares of terracing, coated plants or artificial among others.

For river erosion is primarily used coating with mulch, waterways, infiltration trenches, among others. For flood expansion works are performed or misuse of causes of rivers, building dikes and dams, etc. For earthquakes, for example, structural reinforcements are made in buildings by applying methods of geometric configuration, such as the static equivalent method and the modal analysis method, combinations of shapes are made, certain factors are calculated using both the depth and the area of foundations and reinforcements that are necessary to implement these, including specifications for embankments, slopes and near buildings, among others.¹

These measures will positively impact the environment, quality of life of people living in areas at risk and during the construction phase generate employment. However, they can affect the health of the population, the lifestyle of the community and the mobility of pedestrians and users, and can generate negative impacts on different environmental components in each phase of construction of the project, therefore requires the implementation of actions to minimize these impacts (Collective of authors. 2005).

One way to force developers to implement certain structural measures during the execution of works, is through the adoption of codes or construction standards. In most countries, were adopted in various standards or codes that in one way or another to geological risk management processes and infrastructure construction, within these processes and focused on building and infrastructure, meet the standards for earthquake resistant construction, the project documentation, execution of works, geotechnical standards, among others. These rules indicate what calculations during the execution should be performed, how they should implement certain measures, among other things. <u>Non-structural measures</u> are the most simple and important, and the most used around the world since ancient times. These bring together a set of functional elements related to physical planning and land use, technological tools, education, observation, legal, administrative, among others, which also help manage geohazards indirectly, within which include:

- 1. The design of models, methodologies, strategies, software, among others, to study, assess, manage..., management of geological risks.
- 2. The planning of land use, and with this construction that they are running.
- 3. The legislation of environmental factors that influence the management of risks.
- 4. The incorporation of preventive aspects of the budgets of state and private investment.
- 5. The organization of national and international scientific networks techniques for the investigation of the behavior of different events and associated risks, as well as project development and exchange of experiences.
- 6. The organization of monitoring systems and early warning.
- 7. Other specific measures depending on the types of risks.

There are other methods as those used in the assessment of environmental impacts, such as checklists, matrices, networks, cost / effectiveness / benefit and multi-dimensional models, which could be adapted to estimate the risk (Clarke, 2001) also providing rigor and accuracy requirements needed in the construction processes and infrastructure.

Besides this, it is always necessary to deepen local knowledge, timely, necessary dig into the specifics of each region, and that includes climate, geology, anthropomorphism, history, population characteristics, intent of use, etc., Or for the management of geological risk, one must also have completed certain steps of knowledge acquisition, both in individuals who perform the management and the institutions responsible for the investment (Galbo, 2009), all in an environment of multidisciplinarity.

A current variant is the adoption of models. A model is the result of the process of generating an abstract representation, conceptual, graphic or visual phenomena, systems or processes to analyze, describe, explain and simulate these phenomena or processes. ² Today's systems or models of technological innovation are becoming increasingly complex. The assimilation of new technologies is not a passive, nor is achieved only by training the technical staff and operators in other countries as often happen. They need a culture around these technologies, an entire local culture in which staff training is based on domain knowledge and in depth, the laws and principles that govern it. This allows not only operates efficiently, but face new and unexpected situations, make necessary adjustments and innovations creatively develop increased on the same (Group of authors. 1999).

On the other hand, it is known that many scientific results in terms of disaster risk management are not applied in business practice, in many cases, issues with economic and institutional factors, characteristic of the international situation and other by administrative status, knowledge, organization, control management (Galbán, 2009). This is compounded by the low disclosure in the world of the results obtained by many scientists for its

widespread use, the virtual absence of focal points, and the need to develop an awareness and appropriate calculations as to the levels existing geologic hazards and risks.

Processes management and geological risks management

A late of the eighties of last century, and derived from the need to increase the quality of economic and productive processes of enterprises in the developed capitalist world, there is a new management tool, which initially was called or process management process approach, this tool, in the year 1994 was adopted by the ISO as a standard for improving quality management, ISO 9001. Since its emergence has had several subsequent versions in 1998, 2000, 2001, 2003 and most recently in 2008.

Process management can be conceptualized as how to manage the entire organization based on the processes, these being defined as a sequence of activities to create added value on an entry to get a result and an output which in turn satisfies customer requirements (Negrin, 2006).

The process approach is based on:

- The structuring of the organization based on customer-facing processes.
- The change of the organizational structure from hierarchical to flat.
- Functional departments lose their raison d'etre and are multidisciplinary groups working on the process.
- Managers and supervisors fail to act and behave like cowards.
- Employees focus more on the needs of their customers and less on standards set by his boss.
- Using technology to eliminate activities that do not add value.

The process approach requires a logistical support, which enables the management of the organization from the study of the flow of materials and associated information flow from suppliers to customers. The customer orientation, or provide the service or product for a given level of satisfaction of the needs and requirements of customers, represents the fundamental gauge of corporate profits, thus obtaining an efficient supply management and timely response to the planning process.³

Companies and organizations are as efficient as are their processes, most of which have become aware of what was previously stated, have reacted to the inefficiency representing departmental organizations, with their niches of power and excessive inertia to change, promoting the concept of the process with a common focus and working with an objective view on the client. ⁴ The main advantages of this approach are:

- Align organizational objectives with the expectations and needs of customers
- Shows how to create value in the organization and
- Points out how they are structured flows of information and materials
- Indicates how actually does the work and how to articulate the customer supplier relationships between functions.

The process approach is currently applied in conjunction with the theory Denim Cycle ⁵, which in principle suggests that the quality management processes generated by an activity must be cyclical and is in line with four stages: Plan, Do, Check and act. This means that an organization should always be improving corporate acting or correcting previously planned and done to improve it or what is the same as continually improving the management of the company, also allowing the products or services in the process of exploitation and consumption, become real laboratories that process.

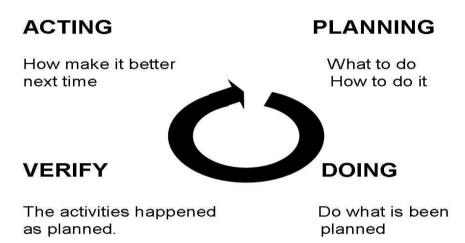
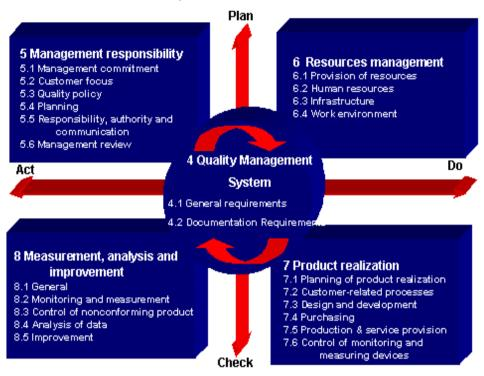


Fig. 4. Denim cycle

For the implementation of process management approach to an organization, it is essential among other things, create the necessary cognitive and technological conditions. Many companies take years to implement it in its entirety, and its implementation, first requires a thorough investigation of the behavior of all components of the organization in all its facets, or must do science. It also requires a strategy in the medium and long term. The most common is to be introduced in stages or subsystems, for example, sub-economic management, human resources, design, general services, production, etc.

Attached to this is to identify an approach is also used certification of compliance with its requirements. This certification is done internationally by the ISO, which assigns a panel of arbitrators or advisers, who are responsible in different countries to carry out the audit inspection process and, finally, after verifying in practice correspondence, from the extension of the certificate of quality compliance with ISO 9001 in the subsystem inspected. This certificate has an important significance, as it proves to other organizations or outside this sector, and society in general, the activity, product or service they perform, comply with all requirements necessary for the purpose with which designed and with high quality, that also increase the prestige of the organization to the international community.



The 23 Requirements of ISO 9001: 2000

Fig. 5. Requirements of ISO 9001/2000

It should be noted that under the principle of managing processes in the world have been many working tools in various areas of human development, so much so that several of the ISO standards that emerged later, are also developed in the environment processes.

The current management of construction projects, regardless of their particular characteristics, is moving steadily towards process-based schemes, such as in the rest of the industry and services. These processes are not always well defined, lie necessarily in the implementation of quality systems and its far more classical definition (quality control, quality assurance) and involving the full set of activities to be developed. However, for the client of a construction project, there are certain processes that are more significant, in that they affect their own effectiveness as a manager, than others, which nevertheless still important in the entire business.

Perhaps the three most significant groups of processes for the customer are those relating to the economic control of the project (quantitative control), those that affect the quality of the product will receive (quality control) and, finally, the fulfillment of milestones in execution (control limits). The processes listed above, are supported by others who have most influence on those who carry out the project, such as the administration itself, the implementation of the various fractions of the project, etc.

The whole process generates a significant amount of documentation that must be preserved, distributed and evaluated. Contrary to the widespread view, this documentation should not have a volume greater than if quality systems are applied to production.

Transfers of technology in business management and management of geological risks to the developing countries, suggest the analysis of the technological, environmental conditions, social and economic conditions of each country. The advantage of representing the process management technology improves several aspects of business management, where the management of quality in their services or products is increased and enhanced in particular. International experience has acknowledged progress developer in the implementation of process management in various facets of economic and social development of countries, is considered a relatively young subject and novelty, which calls for more research to accurately set and increase aspects in the ISO standards, which do not include the management of geological hazards within their applications.

The management of geological risks is also a process that has certain peculiarities in civil engineering projects or hydraulic. If you need to understand the process approach, using its bases to the management of geological risks in these projects is developed, it is necessary interpret its components, such as "organization" would be the construction company executing the project construction or infrastructure the "customer" would be the investor, the "processes" are the stages of the project, the "threads" could be for example the seismic risk assessment in the preliminary stage, and the procedure could be the way to proceed with the seismic risk assessment. There is no difficulty in the interpretation and application of general principles of process approach to the management of geological risk in the construction processes and infrastructure, an issue that also pursue the same objectives of the approach and its advantages.

Taking into account that eventually the management of geological risks in construction and infrastructure works, which is looking to improve the final quality of them to be better able to withstand the geological events. You can say then that is correct adopt the principles of process management to model the geological risk management processes and infrastructure construction companies and develop institutions for them. In other words, this management can be implemented within a technological paradigm based on process management.

Model Proposition for geological risk management

The knowledge management model proposed in this contribution, part of the recognition of the need to improve the management of geological hazards in the construction processes and infrastructure, made by individuals and institutions directly or indirectly involved in them, and used for this description of the steps or actions in the threads that make diagnosis, design, implementation and evaluation. Its aim is to show the functionality of the indicators analyzed in stages or diagnostic procedures, design, implementation and evaluation, which can be developed to express and evaluate the organizational management of geological risk. Moreover, this modeling is not inconsistent with the desires and objectives of the regulations in force internationally, the problem is that according to the analysis performed, there is no single technology model that meets the necessary requirements, enabling approved and unifying quality criteria as far as geological risk management concerns, and also follow international standard patterns for these issues since the project is conceived until its conclusion. The risk management model proposed geological, is functional at the same time, is a representation of what could be an alternative and inclusive knowledge management, which serves both the organization and its environment.

The proposition of the model is based on different aspects that must be met, and which form part of the international situation discussed above, these include:

- The investment process.
- The system of codes, rules and current legal regulations, which intervene in the management of geological risks.
- Processes management.
- The reality of the construction companies.
- The measures, regulations and national and local policies, proposed and implemented by the government and institutions.
- The international conventions and treaties on environment and disaster management.
- Multidisciplinary involvement in research and implementation of solutions.

The tasks to be carried in every action of the processes are subject to the conditions to be created in each organization and can be used various procedures and techniques such as Benchmarking, Reengineering, the SWOT matrix, among others.

Processes	Actions
Diagnosis	 Analysis of the current situation. Establish working definitions. Establish current strategic position. Analysis of resources. Requirements Analysis.
Design	 Development of strategy knowledge. Definition of strategic goal. Architectural design knowledge. Creating organizational climate.
Implementation	- Implementation of the plans developed. - Revision of the strategy.
Evaluation	- Implementation of measurements. - Interpretation of results.
TILLAC 1	

Table 1. General components of the model.

The resulting model of our research should follow the steps raised in a general methodology designed for different stages of project implementation, by adding to these the one

conceived by Denim, or continuous improvement. So this methodology includes four stages of geological risk management, for whom and under what is deducted from the literature review, described then what are the key actions to be performed.

- 1. Preliminary Stage (diagnosis and design processes)
- 2. During the project implementation. (Part initial implementation)
- 3. Stage of project completion. (End of implementation)
- 4. Continuous improvement process. (Evaluation Process)

Preliminary Stage

At this stage the companies and institutions conceived the basic ideas of the project, perform diagnostics, designs, application for licenses, permits, contracts, literature review, etc. For the purposes of the model from two of its components:

Diagnosis Process

The aim of the diagnostic process is to determine the corporate resources that express the knowledge of the organization and its use to propose projects that allow the representation of organizational knowledge, their development and use in the qualitative improvement of the organization. The actions included in this general process are:

- Current Situation Analysis: The diagnosis is performed to know the current situation, the result of the completion of this process is to guide the action plans within the strategic development of the organization.
- Establish working definitions: It is necessary to establish a working definition of what each organization means knowledge. For an entity, can be "patent", in other capacities or also "experience". In our object of analysis, states that knowledge is reflected in documents, methodologies, procedures, reports, maps, etc. On the other hand has to do also with the participation of specialists from different disciplines, both in the pursuit of knowledge and the training of trainers.
- Set the current strategic position: It means identifying the level of access or knowledge barriers. This analysis provides the following categories: special, temporal and social. That is, where they reside (entities), what is the relevant time-frame of organizational memory, knowledge sharing, among others, and what is the hierarchical, functional and cultural context is contextualized, that which impedes or promotes the exchange of knowledge.
- Resource analysis: seeks to identify the categories of knowledge that exist, requires the identification of internal and external sources, such as research and development, relationships with other entities, sources that exist or are used in the organization, their relationships, the level which is currently and the level to be achieved.
- Requirements Analysis: Understand the requirements associated with implementing the project, analyzes the nature and the project environment, functionality and action plans.

At this stage, proposed to the specific management of geological risk carrying out the following:

- 1. To determine the social use of the work and general characteristics.
- 2. Make a diagnosis, which take into account the most relevant research results, the available historical information on the occurrence of significant events in certain localities with the resulting effects, or that is available in the institutional archives, the analysis of the difficulties in place to deal with a real natural phenomenon caused by man or the combination of these, besides all that useful information that could be taxed at a better management of geological risk (information management)
- 3. Analysis of the information provided by geological and engineering geological reports earlier reports from the study area or nearby, enabling management geological risk.
- 4. Analysis of data and information provided by the Geographic Information Systems.
- 5. Study of the surrounding environment, identification of key activities related to social and business discipline. (Socio-environmental risk management).
- 6. Study watersheds (surface and groundwater), their relationship to the threat of occurrence of severe weather events and the environment. Influence in the region of study. (Hydro geological risk management).
- 7. Selection of appropriate methods or techniques to analyze the information obtained.
- 8. Interpretation of the relationship between the occurrence of various natural and human phenomena possible to present the proposed work, which should lead to knowledge of the potential presence of danger and the behavior of the levels of vulnerability of areas of investment. Or more broadly stated, total identify threats, vulnerabilities and risks, identify possible single or combined (systematization of geological risk management).
- 9. Identification and review of the main rules governing the implementation of these activities.
- 10. Fabrication of the chips in the process, explained the contents and tasks of each thread of the model for this stage aimed at reducing vulnerability constructive.

The basis on which rests the whole structure of the integrated management of a construction, is the uniform treatment of information and capacity building of knowledge. This also means, uniformity in the processing of documentation, regardless of its source, its origin and its subsequent use (Serra - Pérez, 2007), the implementation of field investigations by specialists in preparing for interviews, surveys, assessments quantitative and qualitative economic, among other techniques, as well as in the training of technicians in areas related to process management.

The ease of use of databases and spreadsheets trade has meant that much information is treated by more and more people within the organization. However, well-managed construction organizations, tools for analyzing data sets are, with few exceptions, non-existent. It is rare to find tools to cross, for example, production data with quality, and even

more difficult to analyze in some other way such data relationships. For these reasons should be narrow as well, which will be or what techniques or methods used to collect and analyze information, and what are the specialists who participate in this discussion, always valuing multidisciplinarity.

In the geological branch in the world are already being implemented tools such as databases that may well be used for risk management, which allow you to organize, process, transform and transmit information to the territory in question, quantitative data and formats, qualitative, logical and formal, so as to give adequate guidance for policies, strategies and plans for environmental sustainable within the country.

On the other hand at this stage includes the identification of the elements that characterize the geological risk and are represented in the bibliographic search and mapping, GIS and geological engineering reports. Is introduced as a factor in the social use of the work, for logical reasons to the determination of influence of the same on the geological environment, dynamic and static loads on the ground, pollution load, etc,. Note that as a tool mention GIS also can be used as previous research document or possess the scope to address the task, irrespective of those made specifically for investment in the implementation plan.

It is significant to note that reading about the vulnerability and the risk of geologists, geophysicists, hydrologists, engineers, planners, etc. can be very different from reading with people and communities at risk. It is therefore necessary to deepen also the knowledge about individual and collective perception of risk and to investigate the cultural and organizational development of companies that promote or impede the prevention and mitigation; aspects of fundamental importance to find efficient and effective means to succeed in reducing the impact of disasters caused by geological events.

Throughout the construction process, the rules have some point of application, it is necessary from this stage to identify what those involved in knowledge management and apply them properly, a key objective diagnosis. These are issues that should appear reflected in the records of the process.

Design Process

The objective of this process is to establish the rationale and technique to be developed on the various projects of knowledge in the organization. Includes the following:

- 1. Developing a knowledge strategy: Aimed at setting the course to enable the organization to go from current state to desired state. Aims to establish development plans and project management.
- 2. Defining a strategic goal: It aims to set the address to which projects are targeted. For a goal is met, must have the following characteristics:
 - Specific: clearly defined so that anyone can understand and know what is to be achieved.
 - Measurable: from proper design of the indicators.

- Consensus: This facilitates the response to changes that could involve the modification of a target as the project progresses. This consensus is based on sharing information and building commitment around the project.
- Real: It should reflect the actual scope around each of the factors involved in its development.
- Time frame: Requires a certain time frame, setting a reasonable goal according to the resources, knowledge and experience available.

Once defined, the goal should be broken down into objectives, depending on the level of performance to be raised. If the goals are verifiable, they should explicitly presents the achievements and deadlines to be met, i.e. should be described in terms that will generate strong indicators for assessing the associated implementations. Also bear in mind the context that explicitly defines the vision, goals, and corporate philosophy that represents the entire organization.

Corresponding to this is accomplished by designing architecture of knowledge: in order to establish elements:

- Investments in technology: identifying the needs-oriented support model components.
- The patterns of development or integration of the management model of geological risks: establish guidelines for the development and integration of knowledge management to support the process of geological risk management.
- The architecture of the model diagrams: organization and structure of quality control systems to support the model components.
- The organizational climate: aims to support strategically by management: the expected benefits, objectives and assumptions, developed strategy and its measures, and achieved expected results.
- Training: preparing scientific and technical staff who will speak both in execution and assessment processes and control provided for in the model.

At this stage, proposed to the specific management of geological risk carrying out the following:

- 1. Preparation and delivery of Geological Engineering Task. Study of physicalmechanical properties of soils and its relation to the information obtained earlier, the behavior of the project and surrounding loads, analysis of the geology and geoenvironmental situation in general. This includes the analysis of geological engineering report updated taking into account variations in the behavior of soils and rocks, topography and other factors changing over time. (geotechnical risk management).
- 2. Identification and review of the main rules governing the implementation of these activities.
- 3. Preparation of preliminary report concluding geological risk management, which must include the results of all investigations in the field of engineering geology,

Thank You for previewing this eBook

You can read the full version of this eBook in different formats:

- HTML (Free /Available to everyone)
- PDF / TXT (Available to V.I.P. members. Free Standard members can access up to 5 PDF/TXT eBooks per month each month)
- > Epub & Mobipocket (Exclusive to V.I.P. members)

To download this full book, simply select the format you desire below

